

# Status of Common Terns in Southeast Michigan

Jessica Jozwiak, Detroit Zoological Society



## Overview

Provide a prospective of common terns in Southeast Michigan.

Examine historical and current population trends.

Describe future objectives.

# Common Tern Sterna hirundo LEGEND Year Round Summer (breeding) Winter (non-breeding) Migration Map by Cornell Lab of Ornithology Range data by NatureServe

## **Natural History**

Neo-tropical migrants.

Winter in South America.

Arrive in Michigan in mid-April.

Breeding season May through July.

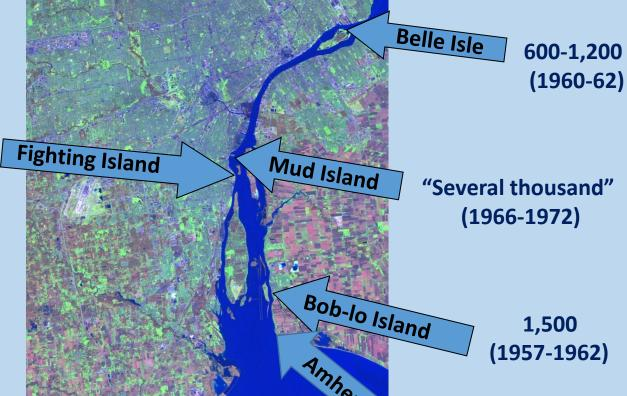
Leave for wintering grounds late August.

#### **Great Lakes Region Status Assessment**



T = Threatened E= Endangered X= Extirpated

Listed as a threatened species in Michigan since 1979



Maumee Bay

**Historic Sites** 

100-500

(1980's)

Over 4,500 breeding pairs 1960-1980

Kleen 1977; Courtney and Blokpoel 1983; Simpson 1972; Blokpoel and McKeating 1978; Ludwig 1962

700-1,000

(1940-1960)

"Hundreds"

(1975-1980)

#### Belle Isle Historic Records

<u>1959</u> – 1,500 adult pairs; 2,914 chicks banded.

<u>1960</u> – 1,200 adult pairs; 2,401 chick banded.

Abandoned in mid-1960's due to human disturbance

Species Numb	Wayne Co., Mich. Ilt up orushed limes	Latitud	No e <u>4230</u> Lon kwater alo		GREAT LAKES SURVEY OF GULL Colony Belle Isle Local Specific Island Topograph River 5' above wate: Water Level  Culls and Terns Species	wayne C y Built up cr r level.	e., Mich.	Latitud	le <u>4230</u> Lon kwater alon	gitude <u>8300</u>
olony Relle Isla Location y pecific Island Topography Bull liver. 5' above water level ater Level  Gulls and Terns Species Pres Numb P	Wayne Co. Mich.  Lit up crushed limes  7el.  Weather Ai  Sent- ber Adult Clutch Pairs Size	Latitud stone brea  Effecting Col  Number Hatched Young	e 4230 Lon kwater aloo ony Success_	gitude 8300 ng Detroit	Specific Island Topograph River. 5' above water Water Level	y Built up or r level.	ushed lime	stone bree	kwater alor	ng Detroit
Species Pres  Gulls and Terns Species Pres  Common Tern 1.	Weather Ai  Sent- ber Adult Clutch Pairs Size	Ffecting Col	ony Success_	ng Detroit	Water Level  Culls and Terns	r level.		ffecting Col		
Gulls and Terns Pres Species Numb Common Tern 1.	Weather Ai	Number Hatched Young	Percent Chick	Number	Gulls and Terns	, Present- ,	Weather A		ony Success_	
Species Numb P Common Tern 1.	ber Adult Clutch Pairs Size	Hatched Young	Chick							
Common Tern 1.		1			obacras	Number Adult Pairs	Clutch Size	Number Hatched Young	Percent Chick Mortality	Number Banded
				2,914 L	1. Common Tern	1,200				2.401
		1			2					
					3					
***************************************					4.					
		1	1		5					
her Birds Present Adul	lt Pairs Number Young	Number Banded	Remarks		Other Birds Present	Adult Pairs	Number Young	Number Banded	Remarks	
Snotted Sandriper Black Ducks Mallards					 6. Spotted Sandpiper 7. Black Ducks 8. Mallards 9. 10. 11. 12. 13.					
her Important Animals - Cott	tontails			,	Other Important Animals -					•
Island Plant Life - Thistles, Climbing nightshade, butter and eggs, common cinquefoil, wild lettuce  Trees - None					Island Plant Life - Thisties, climbing nightshade, butter and eggs, common cinquefoil, wild lettuce.  Trees - None					
Shrubs - None					Shrubs - "					
Grasses and Weeds (Herbaceous Plants) -					Grasses and Weeds (Herbaceous Plants) -					
es -					Dunes -					
Use of Plant Life by Gulls and Terns -					Use of Plant Life by Gulls and Terns -					
Remarks -					Remarks -					

#### **Reasons for Decline**

Habitat Loss: Ring-billed gulls; fluctuating water levels; overgrowth of vegetation.

Low productivity: Predation of eggs, chicks and adults.

Human disturbance.

**Environmental contaminants.** 



#### Mud Island 1920's



Fishing cottage present.

#### Mud Island 1949



Water levels rose created a shoal; cottage was destroyed.

#### Mud Island 1967



Dredge spoils were added to existing shoal. 1966-1972 "several thousand chicks were banded".

10 Construction of Shipping Channels in the Detroit River: History and Environmental Consequences

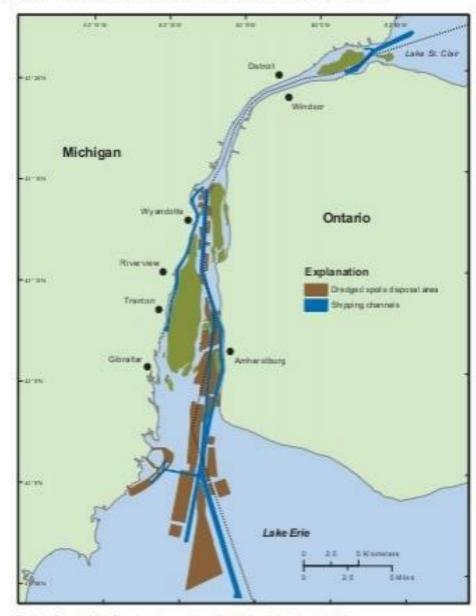


Figure 5. Extent of Detroit River channel construction and strategic special populations in 2000.

## **Mud Island Present Day**

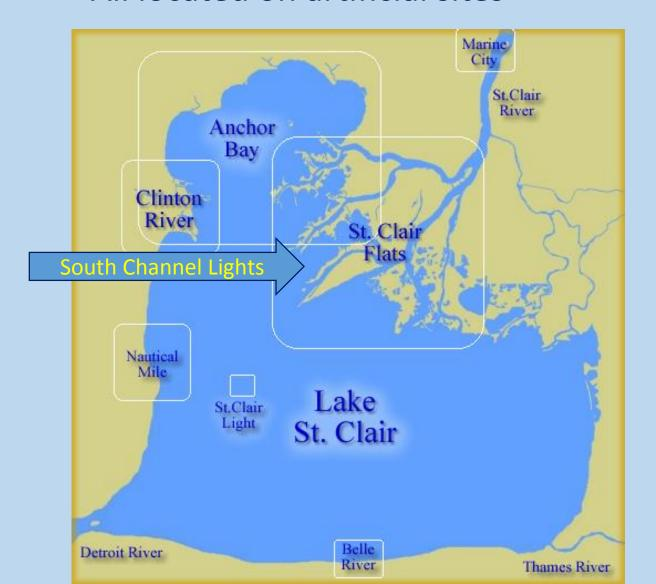


Shoal now covered in dense vegetation – no longer suitable for common tern nesting.



#### **Four Present Day Sites**

All located on artificial sites



#### **Grosse Ile Free Bridge**




Terns nesting since early 2000's on bridge piers.

Habitat modification in 2003.

Approx. 107 breeding pairs in 2011.

Approx. 30 individuals in 2017.

**Unmanaged last 3 years.** 



## **Grosse Ile Toll Bridge**



Approx. 100 breeding pairs in 2011.

Approx. 120 individuals in 2017.

Owned and managed by The Bridge Co.

Two isolated piers – south and north sides of toll-bridge.

Annual vegetation management.

Habitat modifications in early 2000s.

Terns nesting since late 1990s.



#### **Belle Isle**



Historic site abandoned in the 1960s.

Habitat modification in 2008 and 2013.

Using social attraction methods – decoys and tern calls annually.

Owned by Great Lakes Water Authority.

24 breeding pairs in 2011.

28 breeding pairs in 2017 and 12 chicks fledged.

Managed by Detroit Zoo.



#### **Lake St. Clair**

Near the southeastern tip of Harsens's Island in Lake St. Clair.

On one of two old south channel range lights.

Structures supported by non-profit group *Save Our South Channel Lights*.





Habitat modification in late 2012.

Discontinued: Close Navig. 1907

Approx. 98 nesting pairs in 2013.

Approx. 130 nesting pairs in 2017.

Semi-annual vegetation management.

Managed by Detroit Zoo.

## **Limiting Factors**

#### Annual investment in:

- Predator control
- Habitat management
- Monitoring

The amount of productivity is correlated to the amount of time invested in all of these.



## **Summary and Objectives**

Location	Nesting Pairs in 2017	Limiting Factors	Objectives Going Forward
Grosse Ile Free Bridge	15	Predation Flooding	No Management
Grosse Ile Toll Bridge	50	Predation Management Logistics	Managed by the Bridge Co.
Belle Isle	28	Predation	Continue Management
Lake St. Clair	130	None	Continue Management
TOTAL	223		

## **Stoney Island Shoal**

**Great Lakes Restoration Initiative** 





