
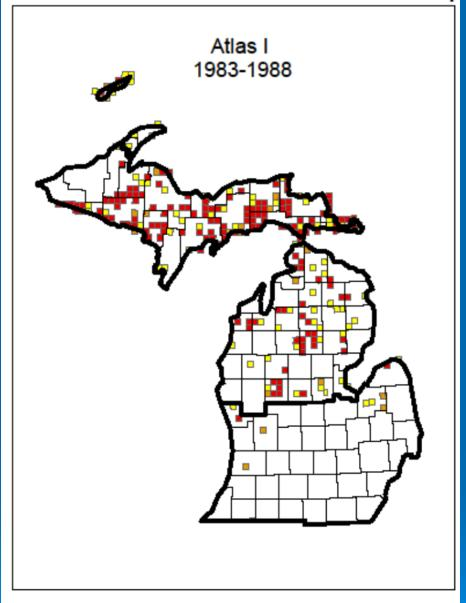
## Osprey in Southeast Michigan; Adaptable Birds to an Urban Environment







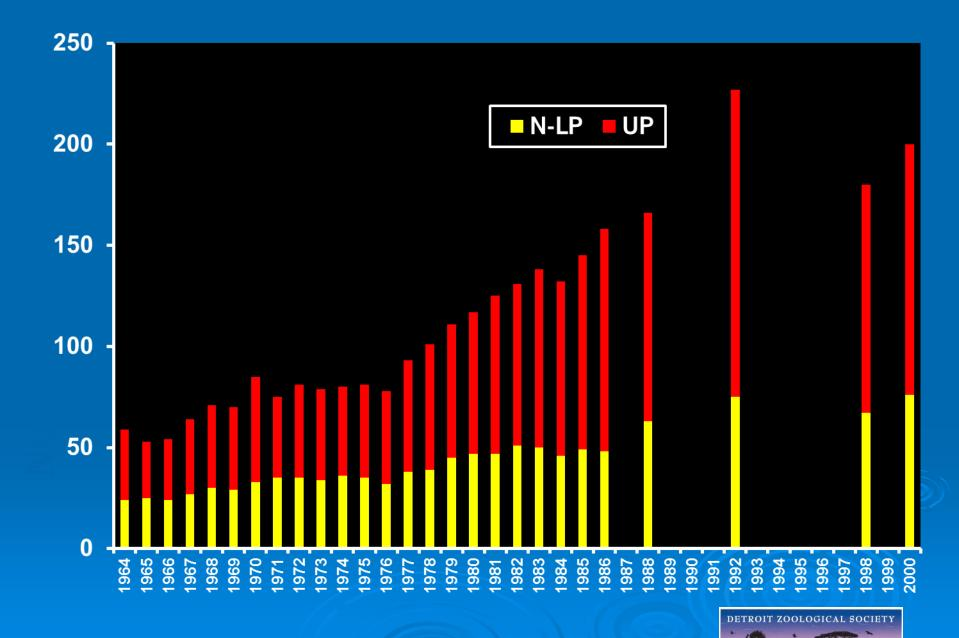


2009. Kalamazoo Nature Center. Compiled using MBBA I and MBBA II data in Oblique Mercator Hotline Projection, on PLSS Township file provided by MIDNR.

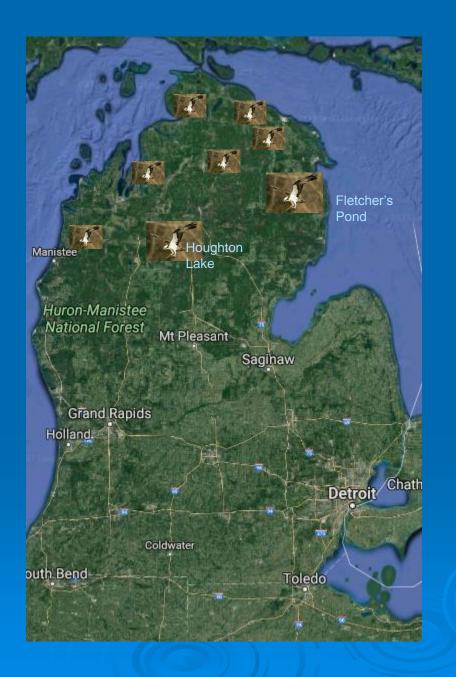
# Osprey Breeding Populations in Michigan had a "Northern Distribution"

First documented nest in Kalamazoo County in 1999















#### OSPREY TRANSLOCATION

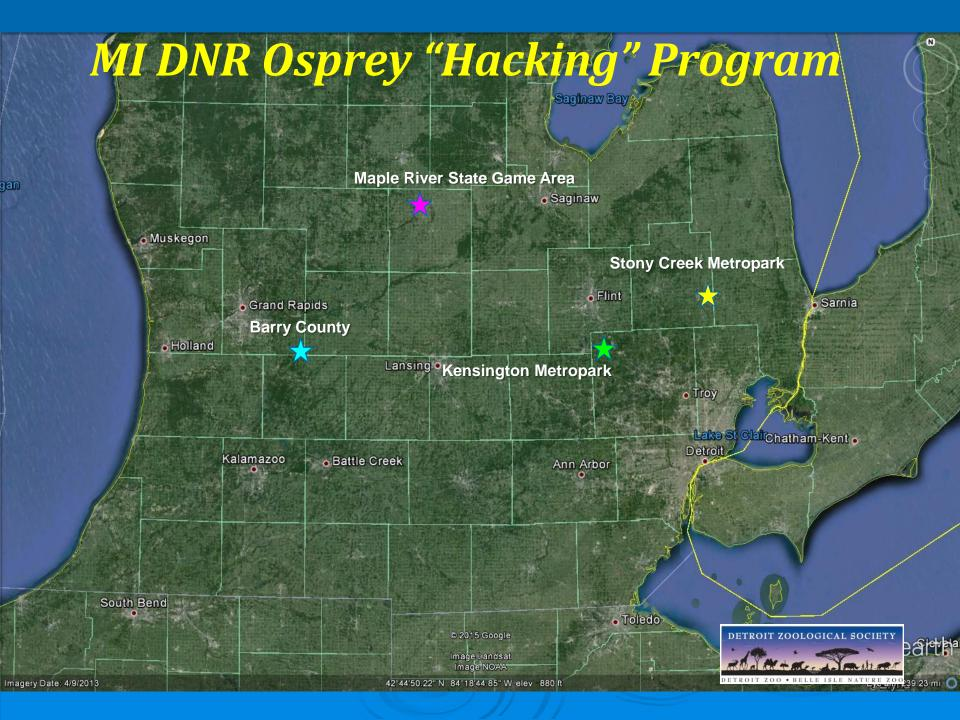
- Establish a breeding population of osprey in southern Michigan.
- Opportunities for viewing wildlife.
- > 30 pairs in southern MI by 2020.
- > Ten year program.









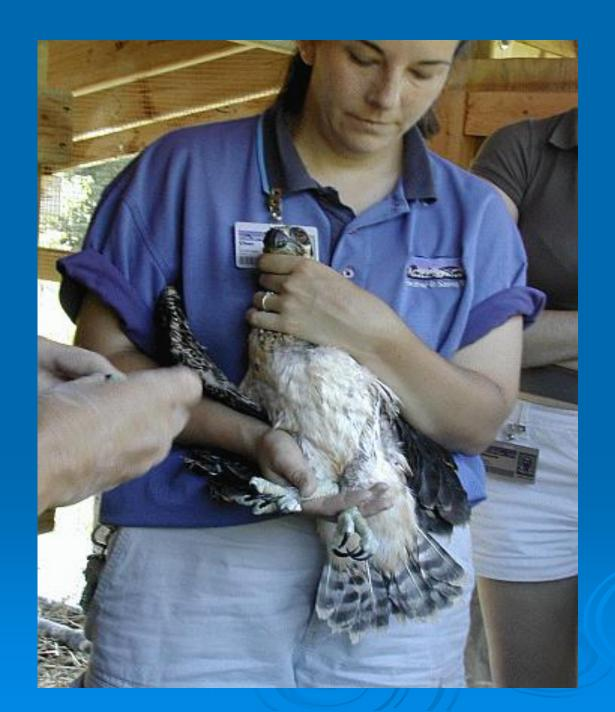


Year	Maple River SGA	Barry County	Kensington MetroPark	Stony Creek MP				
1998	4		4					
1999	6		6	Sarnia				
2000	5		6					
2001			6					
2002			2					
2003		3		4 Kent				
2004		2		4				
2005		2		3				
2006				4				
South Be 2007				4				
Total	15	7	24	18				





























- 2001 Ospreys observed, no nesting.
- 2002 First known nest in SE Michigan
- C9 nested at Wildwing Lake.










- 2003 Two nests; four chicks.
- > 2004 Three nests five chicks.
- > 2003 Hacking was moved to Stoney Creek.
- > OWSEM formed.
- Birds began utilizing cell towers.






- > 2005 Five nests; nine chicks
- 2006 Eight nests; twelve chicks
- 2007 Thirteen nests; 23 chicks
  - last year of release.







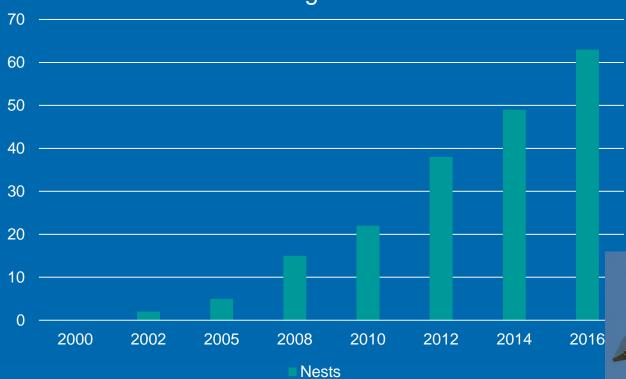
2008 – 2012 Monitor nests and band chicks







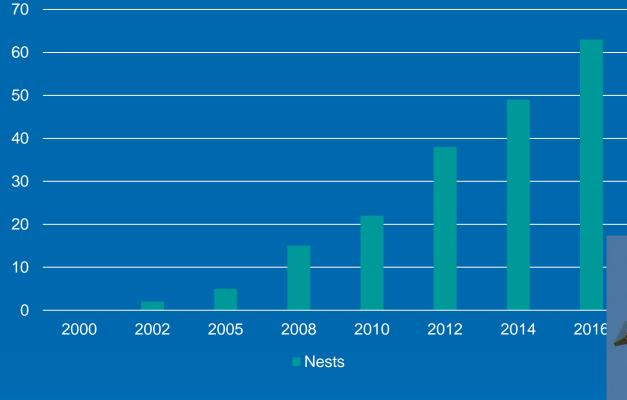
#### SE Michigan Nests







#### Southern Michigan Nests



Establish 30 breeding pairs in southern MI by 2020






## 2013-2017



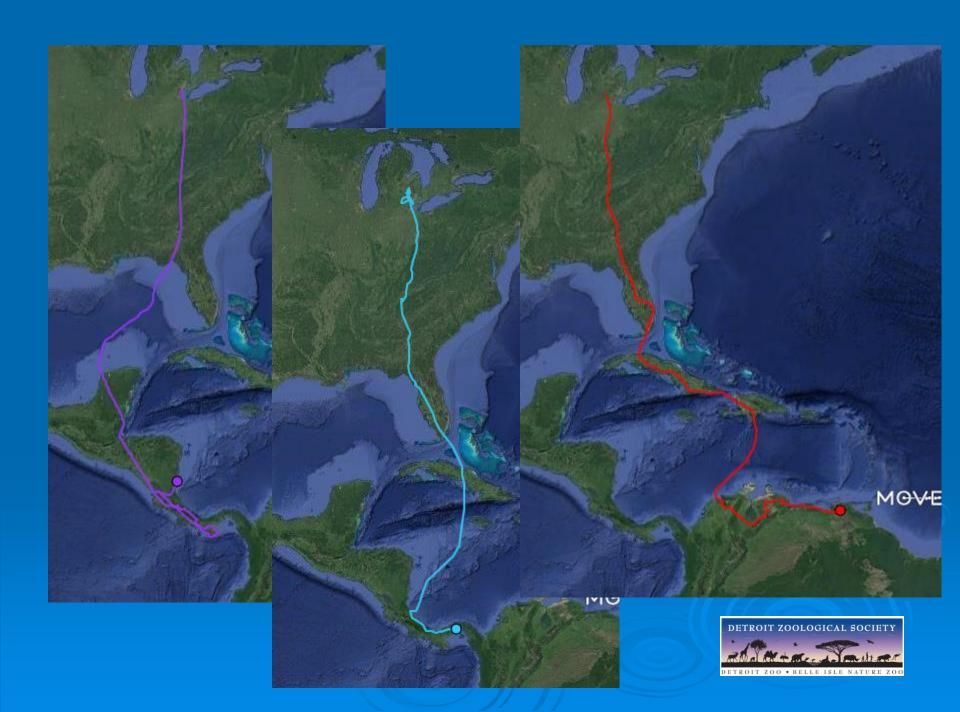


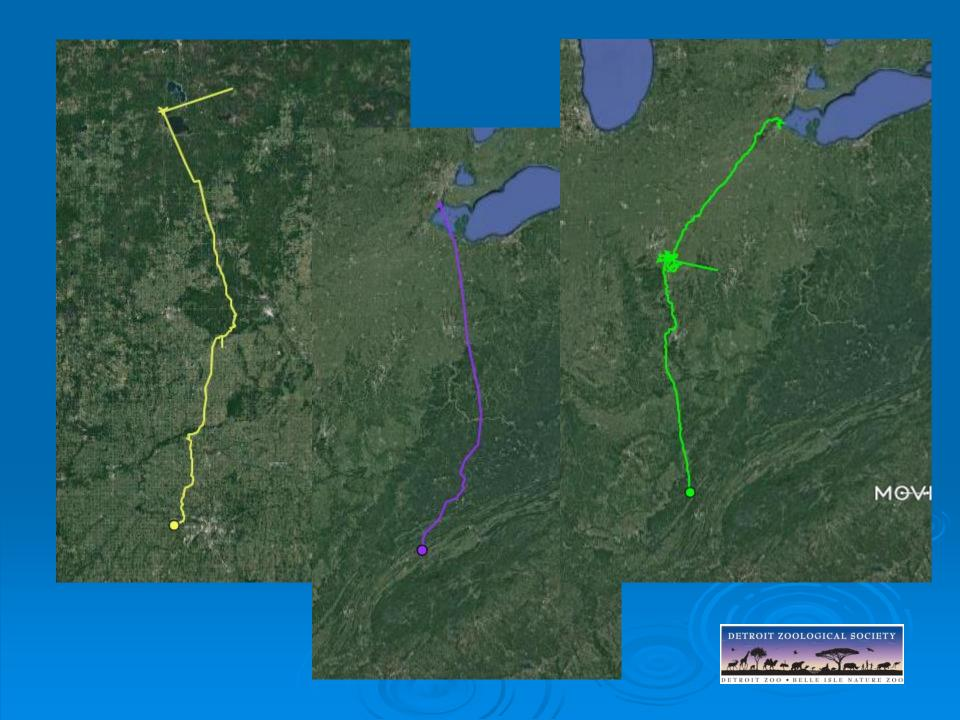
DETROIT ZOOLOGICAL SOCIETY



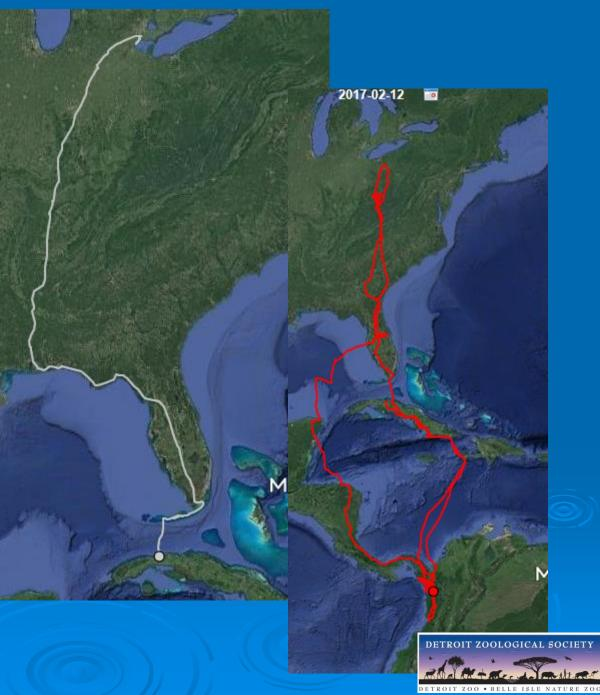


Satellite telemetry









#### > Expanded monitoring efforts.

County	Pairs
Wayne	8
Macomb	2
Oakland	19
Livingston	14
Washtenaw	5
Monroe	7
St. Clair	1



#### > Expanded monitoring efforts.

County	Pairs
Wayne	8
Macomb	2
Oakland	19
Livingston	14
Washtenaw	5
Monroe	7
St. Clair	1
Gennessee	2
Hillsdale	1
Ingham	1
Jackson	2



#### > Expanded monitoring efforts.

County	Pairs
Wayne	8
Macomb	2
Oakland	19
Livingston	14
Washtenaw	5
Monroe	7
St. Clair	1
Gennessee	2
Hillsdale	1
Ingham	1
Jackson	2

County	Pairs
Gratiot	3
Clinton	1
Ionia	3
Kent	2
Barry	3
Allegan	2
Kalamazoo	3
	DETROIT

ZOOLOGICAL SOCIETY

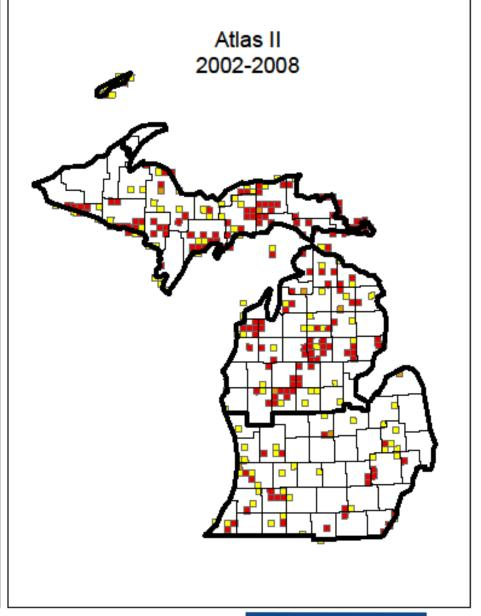
#### > Expanded monitoring efforts.

County	Pairs
Wayne	8
Macomb	2
Oakland	19
Livingston	14
Washtenaw	5
Monroe	7
St. Clair	1
Gennessee	2
Hillsdale	1
Ingham	1
Jackson	2

County	Pairs				
Gratiot	3				
Clinton	1				
Ionia	3				
Kent	2				
Barry	3				
Allegan	2				
Kalamazoo	3				
Houghton Lake	13				
Fletcher Pond	11				
Presque Isle	3				
Otsego County	3				

ZOOLOGICAL SOCIETY

Atlas I 1983-1988





DETROIT ZOOLOGICAL SOCIETY

0 30 60

## Going Forward

- Monitor osprey across lower Michigan
- Standardize the citizen science program
  - Work with current monitors and recruit new participants
  - Visit each nest three times
  - Improve consistency in data collection
  - Identify nest sites across lower peninsula

		OSPREY NEST MONITORING DATASHEET							
Date:	/ /	,		Locatio	on Name	e: Grav	ling Sou	ıth	
Start T	Date:// Start Time::			Location Name: Grayling South GPS Coordinates: 44°38.349′, 84°41.971′					
	End Time::_				Address:				
	/er(s): _								
Nest Lo	cated 0	n:							
	ons/Cr								
				nd of tov				f Busine	ss 75
Go sout	th on firs	st street	past I-7	5 overpa	ass. Got	to end o	f road.		
Describe	all of who	t you obs	erve:						
Nest:									
Adults	S:								
	_								
-									
Eggs:									
Chicks	s / Fled	glings:			DETRO	OIT ZOO	ol ogic	AL SOCI	ETY
					2			-	
					A A	MY		Youth	and the
							-63°	E NATUL	RE ZOO
ADDIT	ΓΙΟΝΑL	СОММЕ	NTS:						

